EuroVelo 12 North Sea Cycle Route



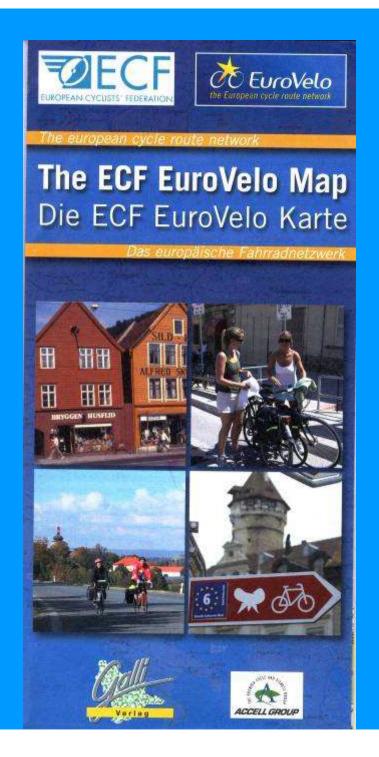
Jens Erik Larsen

Foreningen Frie Fugle, Denmark

& EuroVelo Council

Lleida Catalonia April 2010

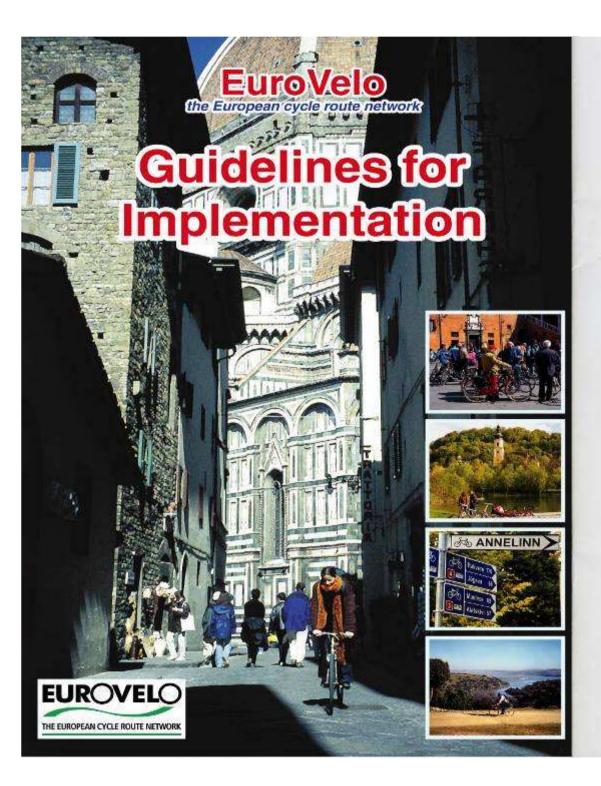







66,000 km of cycle routes across Europe

This map gives you a first overview of the current condition of the European cycle route network **EuroVelo**. On the back of this map is a short description of all 12 cycle routes. Further information for the better planning of your journey you will find on the indicated internet websites as well as on regional and national cycle maps.



EuroVelo

The European cycle route network













Basel 46 km Koblenz 5 km







Aarau Brugg

35 km

12 km



The North Sea Cycle Route

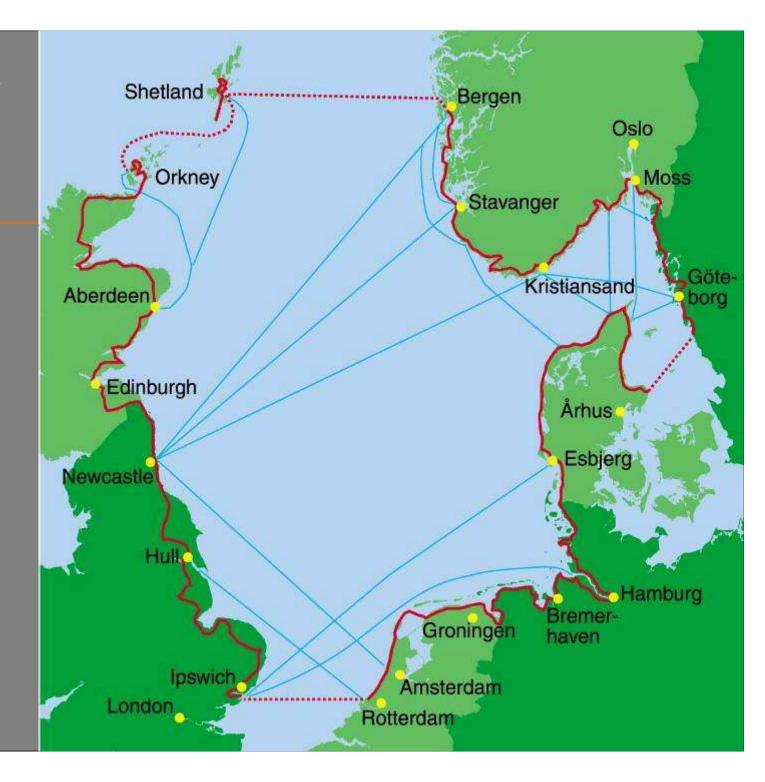
The longest signed cycle route 6000 km

7 Countries

67 Regional partners

700 Municipalities


www.Northsea-cycle.com

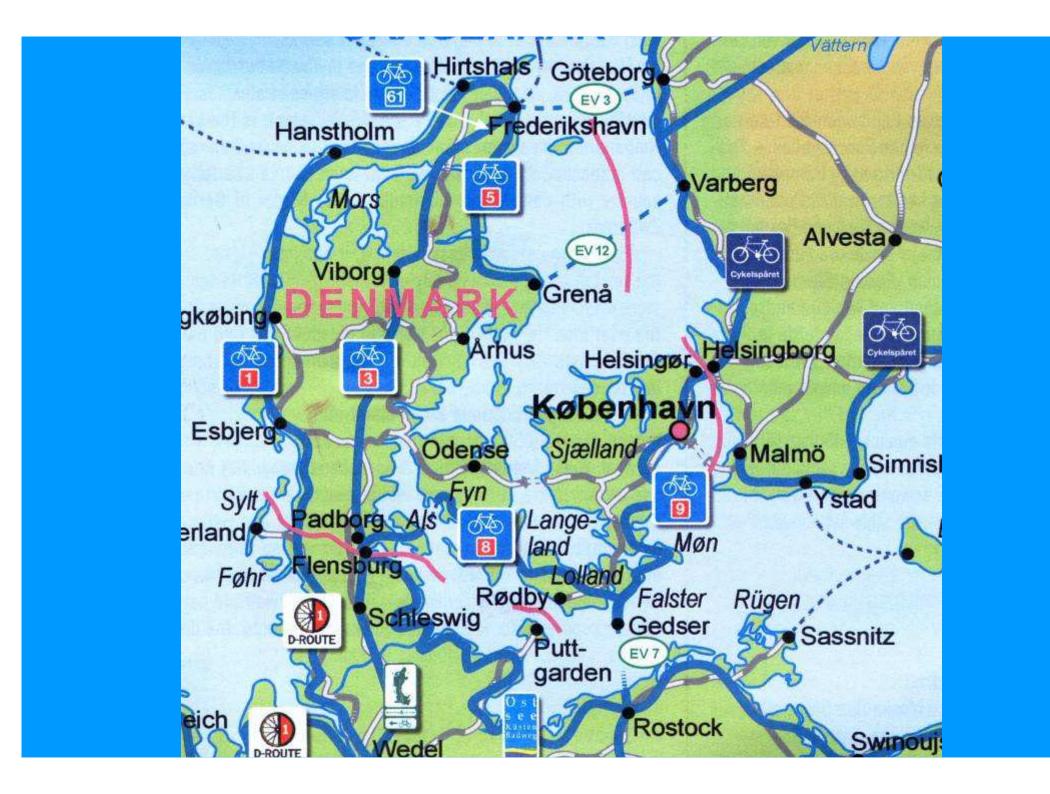







































- 1. Basis (Country, Climate, Landscape)
- 2. Accommodation and other services
- 3. Cultural and natural sights
- 4. Infrastructure for cyclists incl. access and information
- **5. Tourist Product for Cyclists**
- 6. Marketing

